Nature Counts 2 Assessing Natural Areas in the City of Hamilton

Public Open House

November 28th, 2012

Ancaster Library

Presented by: Nicholas Schwetz





Outline

- Project rationale
- History
- Project update 2011
- Where we are in 2012
- The NAI in 2013
- Questions?





Project Rationale

- The City of Hamilton encompasses parts of seven distinct physiographic regions.
- Two major forest regions (Eastern deciduous and Great Lakes-St. Lawrence forest) provide high species diversity.
 Many species at their southern or northern ranges.
- Aquatic, wetland, and terrestrial ecosystems are represented within the City limits.

Project Rationale cont.

- Natural areas in Hamilton incorporate diverse natural features and serve important ecological and hydrological functions.
- A highly urbanized and rural landscape has left many of these natural areas fragmented and/or degraded. This has an impact on species diversity, the presence of exotic species, and quality of habitat.

Project Rationale cont.

- Natural Areas Inventories
 - To examine and update existing natural areas to see if conditions have changed within them
 - To find and report new and existing species at risk
 - To obtain plant community information using the MNR's ecological land classification (ELC) protocol
 - To incorporate all data into a geographic information system (GIS)

History

In 1976,



 a review of existing natural areas information was summarized by Ecologistics and recommendations for environmentally significant areas were made to the Region.

In 1990-91,

 a Natural Areas Inventory was completed in Hamilton-Wentworth under the supervision of the Hamilton Naturalists' Club.

History cont.

- resulting in,
 - 92 natural areas inventoried;
 - a two-volume "state-of-the-natural areas" report including site summaries, flora and fauna checklists, and watershed summaries;
 - a database and technical library supporting this report;
 - hardcopy maps of these natural areas displaying their boundaries, significant species locations, and some vegetation communities.
 - This report also formed the basis for the Region's designation of ESA's in its Official Plan.


History cont.

In 2003,

another natural areas inventory (called Nature Counts)
was completed collaboratively by the City of Hamilton,
Hamilton Naturalists' Club, and the Hamilton
Conservation Authority.

resulting in,

- a two-volume final report entitled the Nature Counts Project: Hamilton Natural Areas Inventory which included site summaries with site evaluations and recommendations, and annotated checklists of flora and fauna,
- updated MS Access and GIS natural areas databases
- GIS-based mapping of natural areas boundaries, Ecological Land Classification vegetation units, and rare species locations
- the Atlas of the Mammals of Hamilton



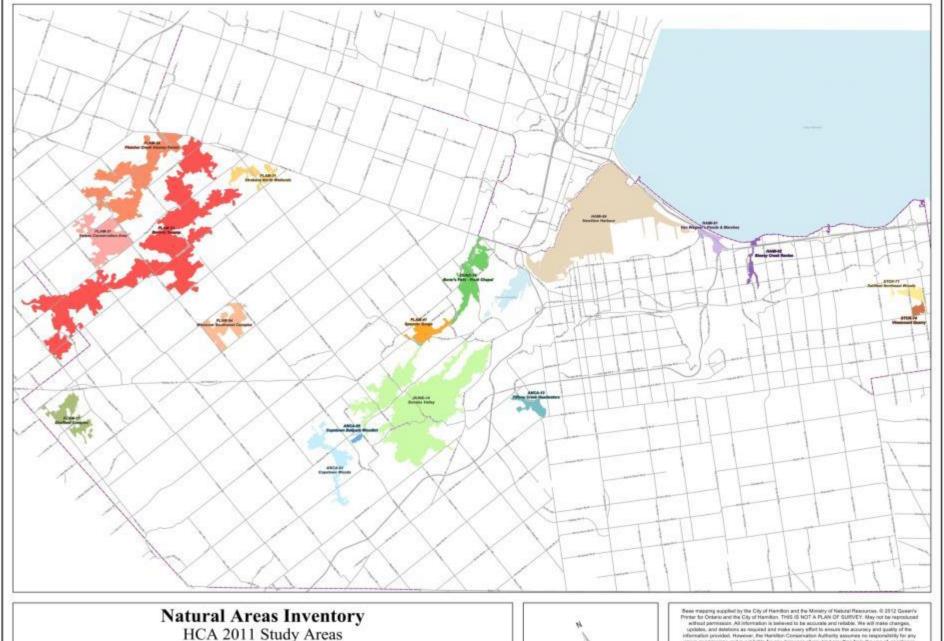
Natural Areas Inventory Project (2010-2013)

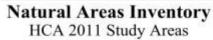


2011 Natural Areas

- Copetown Ballpark Woodlot (ANCA 05)
- Tiffany Creek Headwaters (ANCA 13)
- Dundas Valley (DUND 14)
- Borer's Falls-Rock Chapel (DUND 16)
- Sheffield Complex (FLAM 17)
- Beverly Swamp (FLAM 23)
- Strabane North Wetlands (FLAM 31)
- Vinemount Quarry (STCK 74)

- Spencer Gorge (FLAM 41)
- Van Wagner's Ponds & Marshes (HAMI 61)
- Stoney Creek Ravine (HAMI 62)
- Hamilton Harbour (HAMI 66)
- Saltfleet Northeast Woods (STCK 71)
- Valens CA (FLAM 21)
- Fletcher Creek Swamp (FLAM 24)
- Westover Southwest Complex (FLAM 94)





- Major Roads / Highways

Major Waterbodies

Hamilton City Boundary



Sees magaining exposed by the City of Hamilton and the Ministry of Natural Resources. 9:2512 Gusen's Prorise for Ordanio and the City of Hamilton. THES IS NOT A PLAN OF SURVEY. May not be reproduced without permission. As information is believed to be accurate and reliable, the wind interest changes, updates, and debations as required and make every effort to ensure the accuracy and quality of the information provided. Harvener. For Hamilton Corector auton submits, assumes on responsibility for any services or certains and in not listly for sing demands of any lond resulting from the use at, or retirence and harveners or certains and in the contractor of the contr



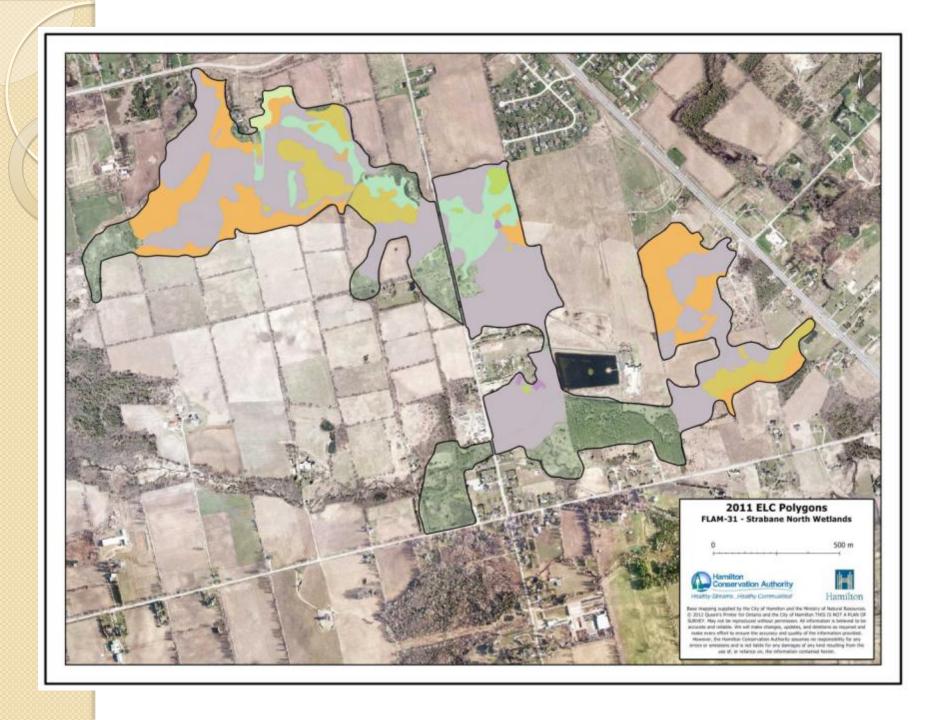


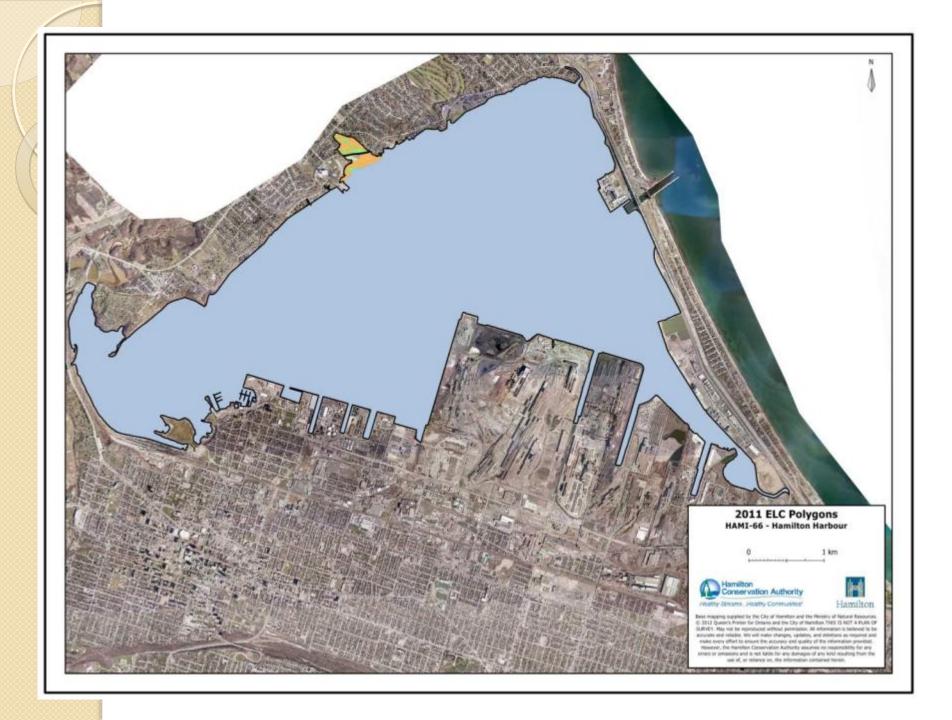
Project Update

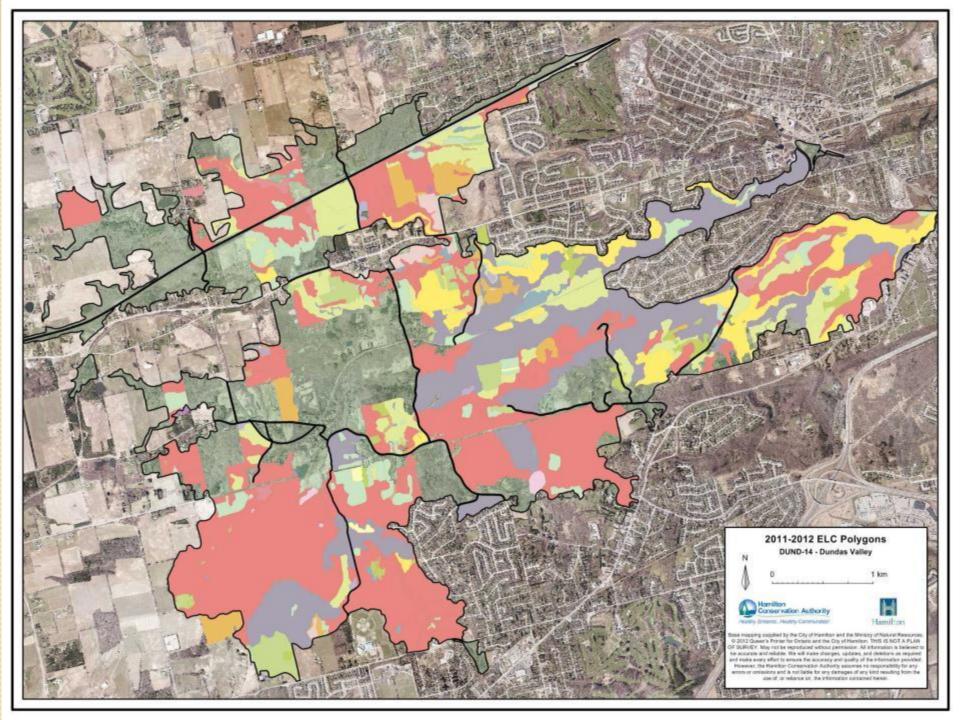
- 2011 Fields Season
 - ELC
 - 3 ESA's were surveyed (originally 6)
 - 1446 ha surveyed
 - Dundas Valley
 - 72% completed
 - 214 unique polygons
 - Hamilton Harbour
 - 100% completed LaSalle Park
 - 6 unique polygons
 - Strabane Wetlands
 - 91% complete
 - 43 unique polygons











Dundas Valley Stats

- 1446 ha surveyed
- Sugar Maple dominated forests
- Chestnuts, Butternuts, Flowering Dogwood, Jeffersons, Tulip Tree,
 Sassafras, small yellow ladies slipper orchids
- Carolinian Species Tulip Tree, Sassafras
- Invasive species garlic mustard, European buckthron, Tatarian honeysuckle, Multiflora rose
- Cliff habitat, Tallgrass prairies, vernal pools (salamanders and frogs)
- Multiple users hikers, bikers, squatters, recreationalists
- Dumping in some areas along roads
- Fragmented areas
- Scattered pine and spruce plantations
- 286ha 100m, 105ha 200m Interior forest habitat- Acadian flycatcher example

Project Update cont.

- 2011 Fields Season cont.
 - Breeding Birds, Butterflies, Odonates
 - Also recorded incidental mammals, herpetofauna (reptiles and amphibians) and plants (rare and uncommon)
 - A total of 297 species: 119 birds, 71 butterflies, 73 odonates, 2 plants, 14 mammals, and 18 herpetofauna
 - II of these are Species at Risk, another 4 are tracked by NHIC and another 81 species are considered to be rare or uncommon in the City of Hamilton.
 - 18 ESA's were completed (originally scheduled for 13)









This portion of the project was partially sponsored by the Hamilton Conservation Foundation

Project Update cont.

- 2011 Fields Season cont.
 - Botany
 - 3 ESA's fully and 3 ESA's partially (short visit looking for significant species) (originally scheduled for 11)
 - Stoney Creek Ravine (HAMI-62)
 - Sheffield Complex (FLAM-17)
 - Saltfleet Northeast Woods (STCK-71)
 - Beverly Swamp (FLAM-23) short visit looking for sig. species
 - Dundas Valley (DUND-14) short visit looking for sig. species
 - Spencer Gorge (FLAM-41) quick visit to rim communities and enhancement areas
 - 5 species known to be rare in the City of Hamilton, 1 uncommon and 1 endangered species

Project Update cont.

GIS and Data Entry

 Everything has been digitized (ELC, SAR and Tracked species)

 All data has been entered into the database except for plants from Anthony (2342 entries, of those 903 unique

species)



2012 Field Season

Staff

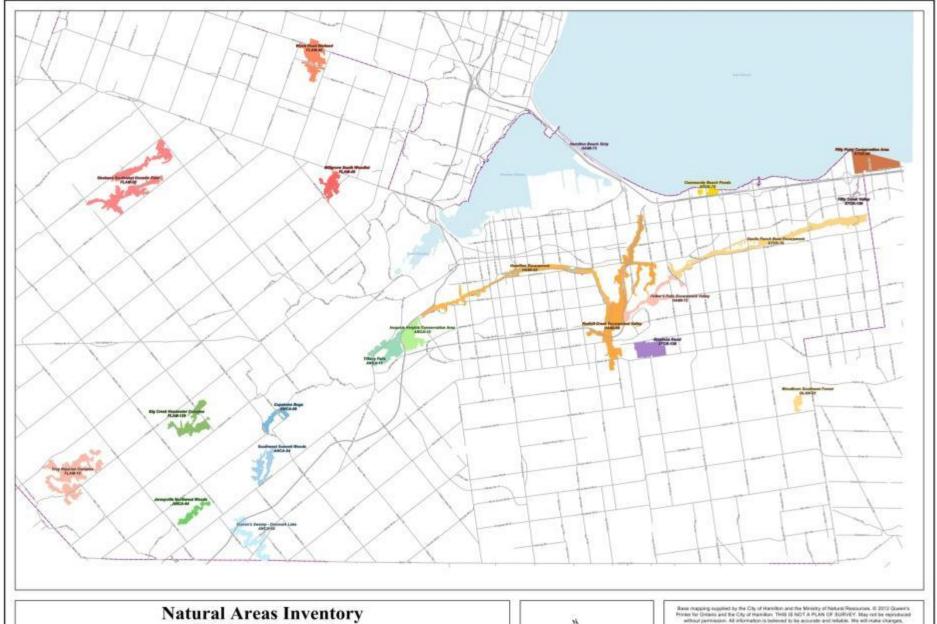
- NAI Coordinator Tawnia Martel
- Bird Surveys Bob Curry
- Botany Anthony Goodban
- ELC Seasonal Crew
- Amphibian Monitoring Volunteers

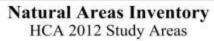
2012 Natural Areas

All 20 of the 2012 natural areas were surveyed (2 additional)

- Curran's Swamp-Dunmark Lake (ANCA 02)
- Southwest Summit Woods (ANCA 04)
- Copetown Bog (ANCA 06)
- Tiffany Falls (ANCA 11)
- Iroquoia Heights (ANCA 12)
- Jerseyville Northwest Woods (ANCA 84)
- Big Creek Waterhead Complex (FLAM 129)
- Beverly Swamp (FLAM 23)
- Troy Riparian Complex (FLAM 19)
- Strabane Southwest Drumlin Field (FLAM 26)
- Millgrove South Woodlot (FLAM 45)
- Wyatt Road Wetland (FLAM 46)

- Woodburn Southeast Forest (GLAN 53)
- Hamilton Escarpment (HAMI 65)
- Red Hill Creek Escarpment Valley (HAMI 62)
- Felker's Falls Escarpment Valley (HAMI 72)
- Hamilton Beach Strip (HAMI 73)
- Eramosa Karst (STCK 135)
- Fifty Creek Valley (STCK 136)
- Community Beach Ponds (STCK 75)*
- Devil's Punchbowl Escarpment (STCK 76)
- Fifty Point Conservation Area (STCK 80)





Major Roads / Highways

Major Waterbodies

Hamilton City Boundary



Base reapping suggled by the City of Hamilton and the Minetity of Natural Resources. It 2012 Queen's Prinder for Orlans and the City of Hamilton THIS IS NOT A PLAN OF SURVEY. May not be reproduced without permission. All information is between to be accorate and include. The self-insect changes, collains, and deboton as regued and make every offort to ensure the accoraty and quality of the secretary produced. However, the Manifette Contention Astronomy searches on Employee permission and a soll labels for any damagnet of any find mailting from the sear of, or relating to the Internation contained feature.





• ELC

- 9 Natural Areas surveyed
- 359 individual polygons
- 34 Community series ecosites
- 1357 ha surveyed



- Breeding Birds, Butterflies, Odonates
 - Also recorded incidental mammals, herpetofauna (reptiles and amphibians) and plants (rare and uncommon)
 - A total of **256** species: **II2** birds, 58 butterflies, 59 odonates, **2** plants, **II** mammals, and **I4** herpetofauna
 - 9 of these are Species at Risk, another 10 are tracked by NHIC and another
 64 species are considered to be rare or uncommon in the City of Hamilton.
 - 22 ESA's were completed (originally scheduled for 21)

This portion of the project was partially sponsored by the Hamilton Conservation Foundation

Volunteer Amphibian Program

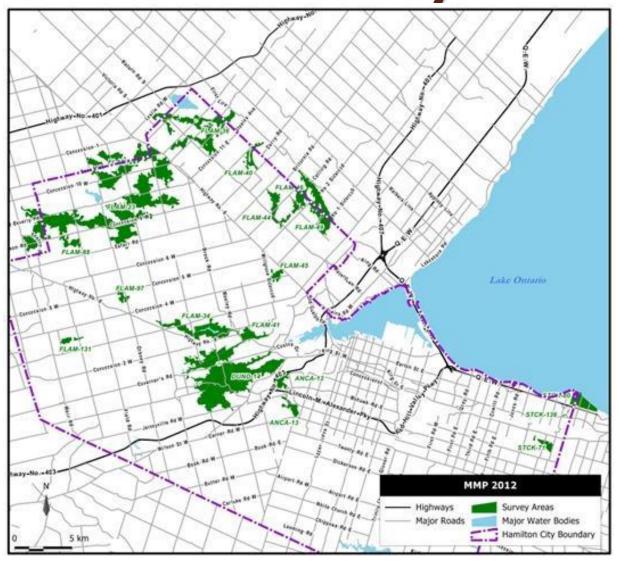
- Partnering with the URBAN (Urban-Rural Biomonitoring and Assessment Network) program from McMaster University
- Citizen science monitoring program for the City of Hamilton, enabling volunteers to experience and contribute to the preservation of wildlife and natural areas within and around the city.

Collect monitoring data for streams, benthic invertebrates, wetland plants, birds,

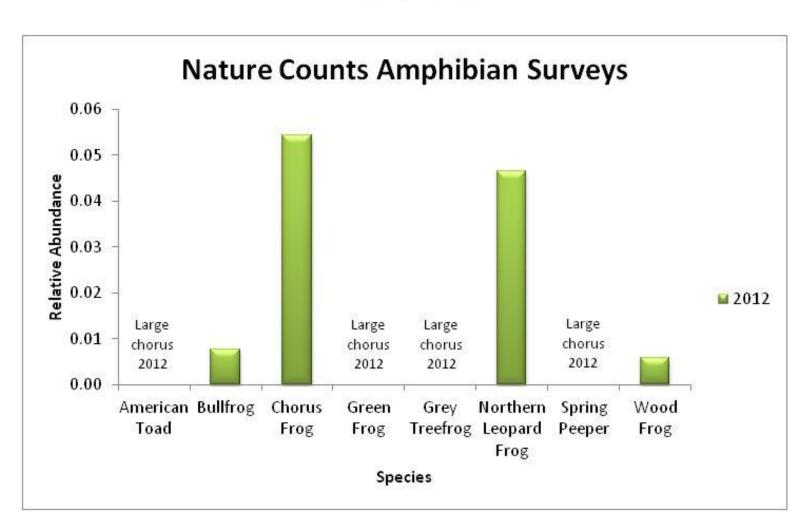
and amphibians.



2012 MMP Surveyed Areas



- Amphibian Results
 - 19 Natural Areas Surveyed
 - 8 species of frogs and toads identified (out of 10 species indigenous to the Hamilton Area)
 - >516 individual frogs/toads sampled



2013 Field Season

Staff

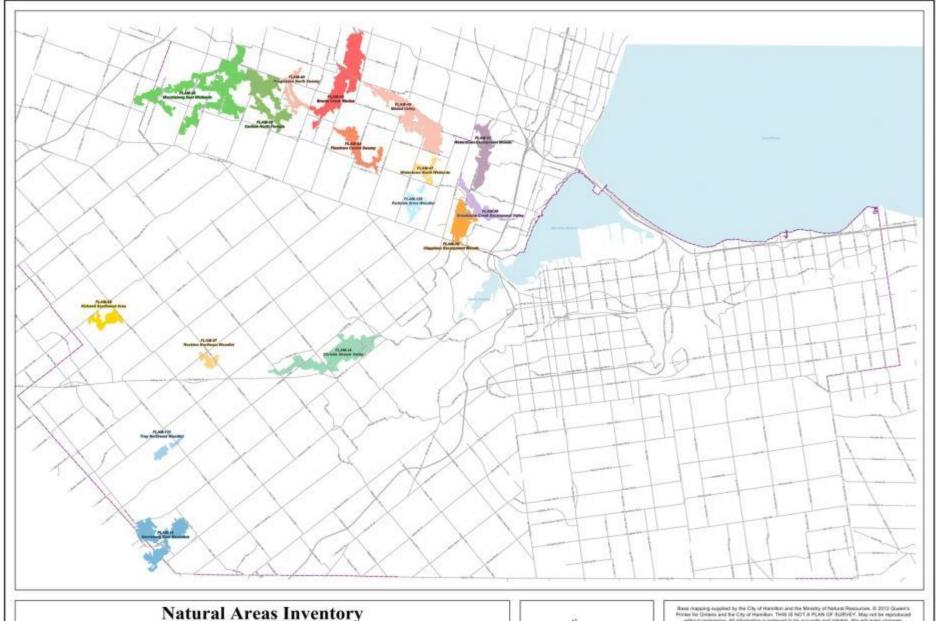
- Nicholas Schwetz NAI Coordinator
- ELC Crew Leader, ELC Technicians
- Bob Curry breeding birds, butterflies, odonates
- Anthony Goodban botany

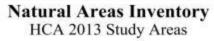


2013 Natural Areas

- Parkside Drive Woodlot (FLAM 128)
- Troy Northeast Woodlot (FLAM 131)
- Christie Stream Valley (FLAM 34)
- Mountsberg East Wetlands (FLAM 36)
- Carlisle North Forests (FLAM 38)
- Progreston North Swamp (FLAM 40)
- Bronte Creek Ravine (FLAM 43)

- Clappison Escarpment Woods (FLAM 48)
- Medad Valley (FLAM 49)
- Grindstone Creek
 Escarpment Valley (FLAM 50)
- Waterdown Escarpment Woods (FLAM 51)
- Kirkwall Southwest Area (FLAM 88)
- Rockton Northeast Woodlot (FLAM 97)
- Flamborough Centre Swamp (FLAM 44)
- Waterdown North Wetlands (FLAM 47)





Major Roads / Highways

Major Waterbodies

Hamilton City Boundary



Base mapping supplied by the City of Hamilton and the Ministry of Natural Resources. It 2012 Queen's Proteir for Ontain and the City of Hamilton. THIS IS NOT A PLAN OF SUPPINE. May not be expression without personan. All information is between 0 be accurate and residue. The will make changes, optians, and decisions as expands and make every offort to ensure the accuracy and quality of the februration provided. Indexion, the Mamilton Contentation Allaholds resources on expendiciting for any errors or aministros and a not liquid for any damages of any ford resulting from the sain of, or relating to immission and a not liquid for any damages of any ford resulting from the sain of, or relating to the information contained feature.





Funders and Supporters

- Ontario Trillium Foundation
- Salamander Foundation
- City of Hamilton
- Hamilton Conservation Authority
- Hamilton Naturalist Club
- Conservation Halton
- McLean Foundation
- McBride/McCallum Foundation
- Ontario Species at Risk Stewardship Fund
- Hamilton Conservation Foundation
- Environment Canada Habitat Stewardship Program for Species at Risk Fund

Questions?

Thank you!

